

CLICK TO KNOW MORE





Geospatial Transition: Powering The World Economy

Excellence in Image & Intelligence

Krishanu Acharya CEO & Co-Founder Krishanu@suhora.com





We're an Indian Space Analytics Product Company simplifying complex data pipeline & analytics for defense applications.



Successfully Supporting Tactical & Strategical Monitoring Requirement back home.



Introducing

MIRKA

Near Real-time ISR 2.0 capabilities for <u>Maritime, Land Surveillance</u> & <u>IMINT</u> Customers.



One Stop Multi Sensor Integrated Imaging..



OPTICAL> SAR> THERMAL> AIS> RF



.. is more Powerful when Combined with Powerful

Exploitation Capabilities.





Near Real Time. Any Weather






Cross Sensor Analytics.





Comprehensive IMINT & Reporting Tool.



Thermal Anomaly Detection



Ship Detection



Border Surveillance




Object Detection & Classification

Integrated Cross Sensor Visualization, Detection, Annotation & Reporting




Maritime Domain Awareness in Indo Pacific.



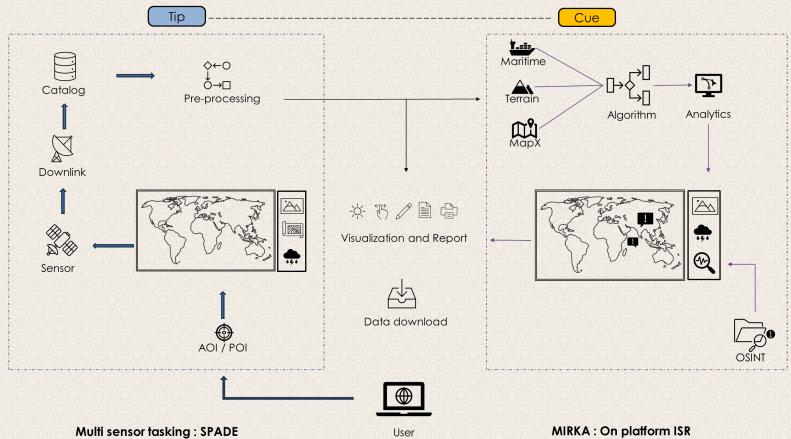




Autonomous Tip-n-cue.





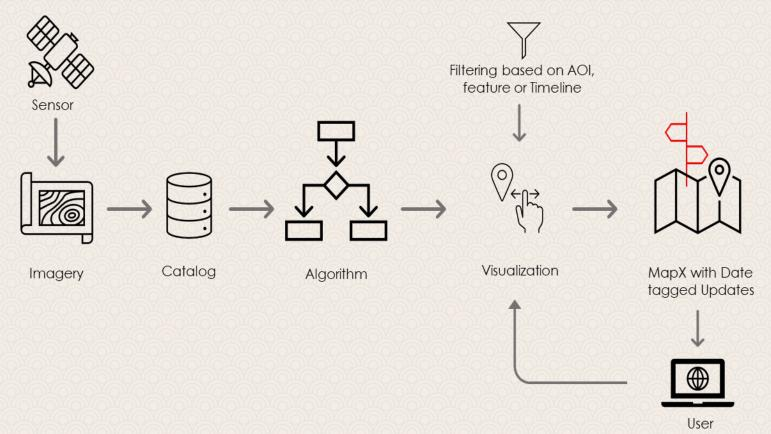




Pro-Active Border Monitoring.

DAILY> WEEKLY> MONTHLY







Post Event Assessment





Pro-Active Disaster Monitoring



27°35'52.57"N 88°38'59.99"E





Suhora Products



MIRKA



Multi Sensor <u>Satellite Data</u> <u>commercially accessible</u> through SaaS Based Platform. Near Real-time ISR 2.0 capabilities for <u>Maritime</u>, <u>Land Surveillance</u> & <u>IMINT</u> Customers. Near real-time Space Analytics Platform for <u>Disaster & Insurance</u> Management.



Thanks!

krishanu@suhora.com +91 99030 66243 www.suhora.com



Image Courtesy & O: ICEYE, SENTINEL, PLANET, SATELLOGIC, SAOCOM, GOOGLE