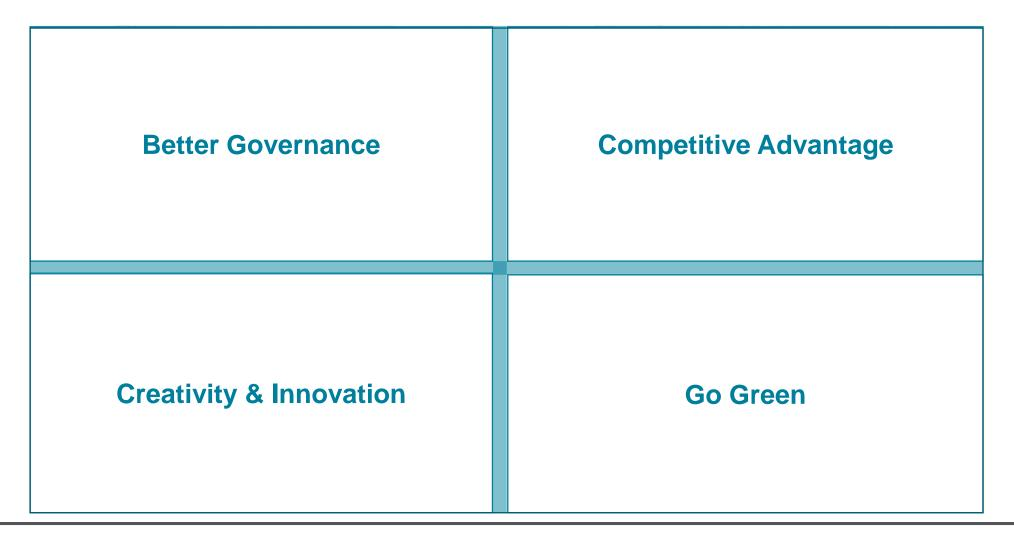
# Hexagon: Shaping the Future of Smart Cities



Ċ



### **Smart City: Key Goals**







### **SMART CITY- Key Components**





3



### Hexagon: Core Competency in Geo Enabled Smart City Operation

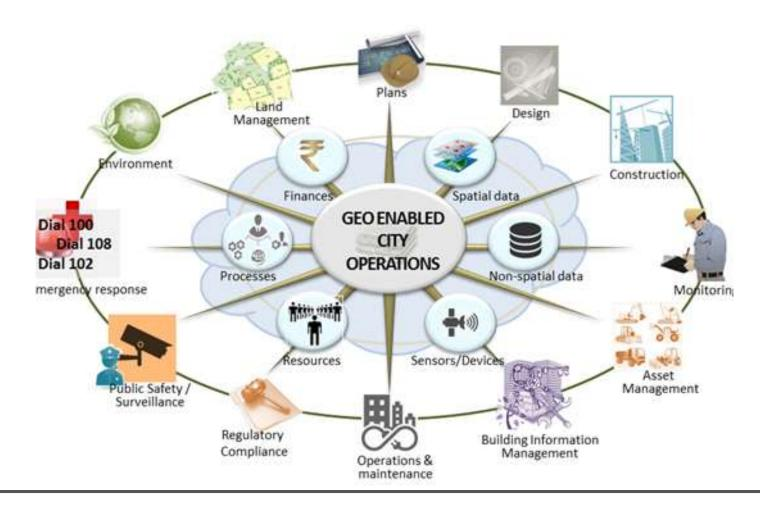
### Location bases information is common to every aspect of smart city

- Design
- Planning & Development
- Management & Maintenance

## Geospatial technology offers a versatile alternative for

- Decision support
- Service delivery,
- Smart visualization,
- Analytics and
- Reporting

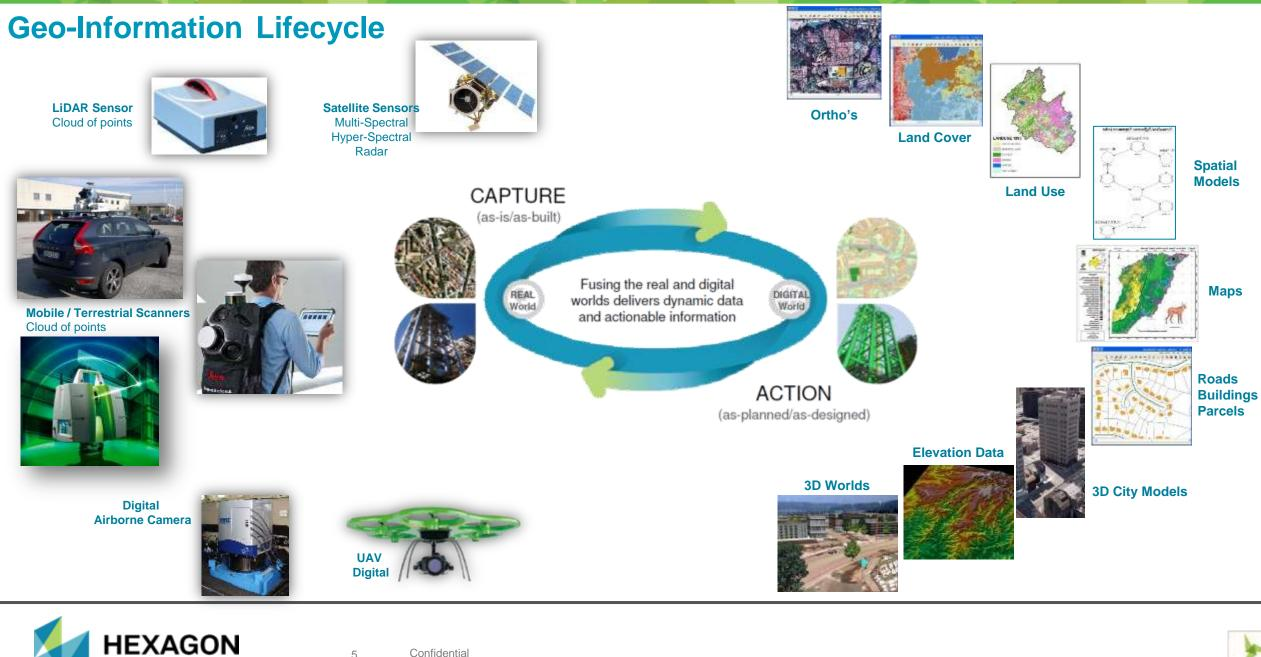
Geospatial forms the backbone of Smart City ICT planning & deployment





Δ






5

GEOSPATIAL

Confidential









### **Data Capture - Today's Technologies for fast, efficient Data Capture**






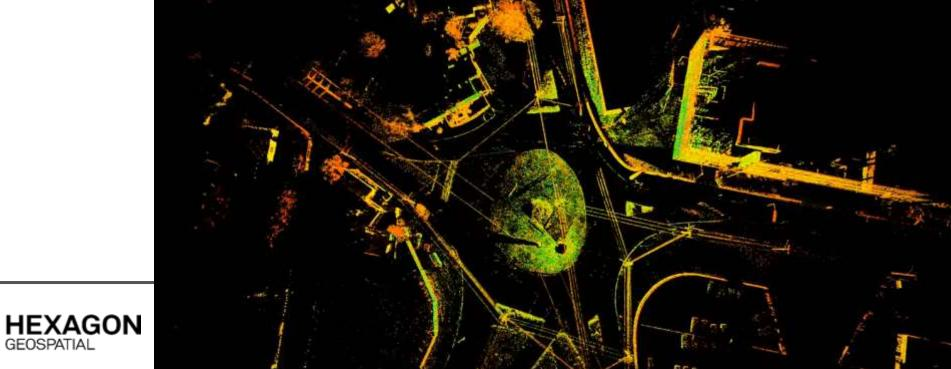
7



### **Smart Data Capture**











**RCD30** Oblique camera

#### **Requirements for 3D City modelling projects:**

- 4 band data, RBG and NIR
- Oblique data
- High image quality
- Large ground coverage
- SW producing vectorized building models





9




### **UAV Platform**







### Data Processing & Analysis





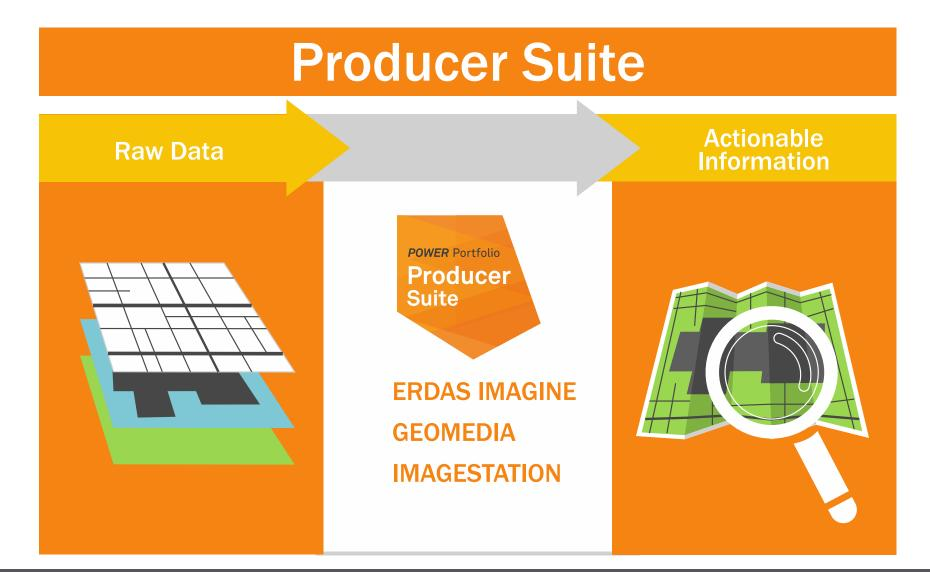


### **The Power Portfolio**



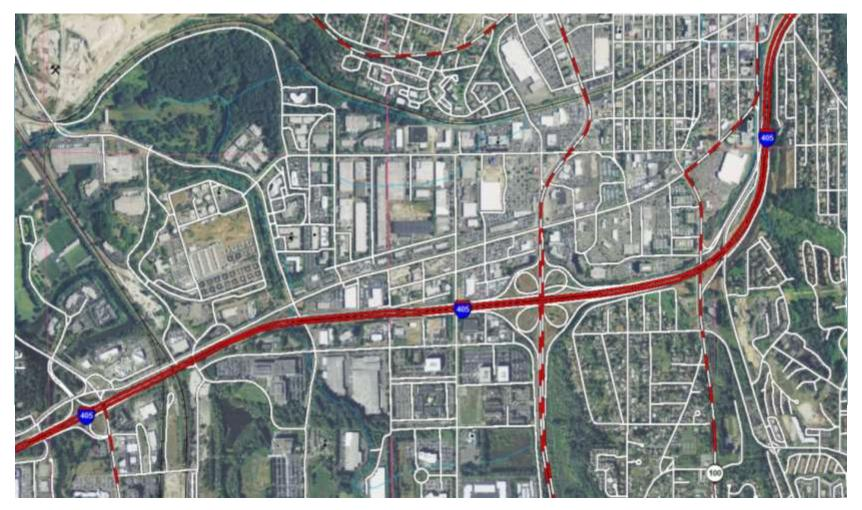








### GeoMedia



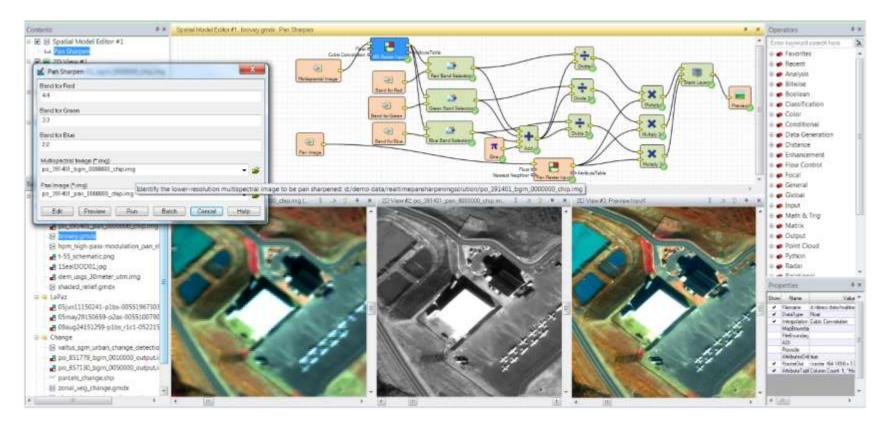
Comprehensive, Dynamic GIS







### **ERDAS IMAGINE and IMAGINE Photogrammetry**



#### A powerful Remote Sensing, Photogrammetry,

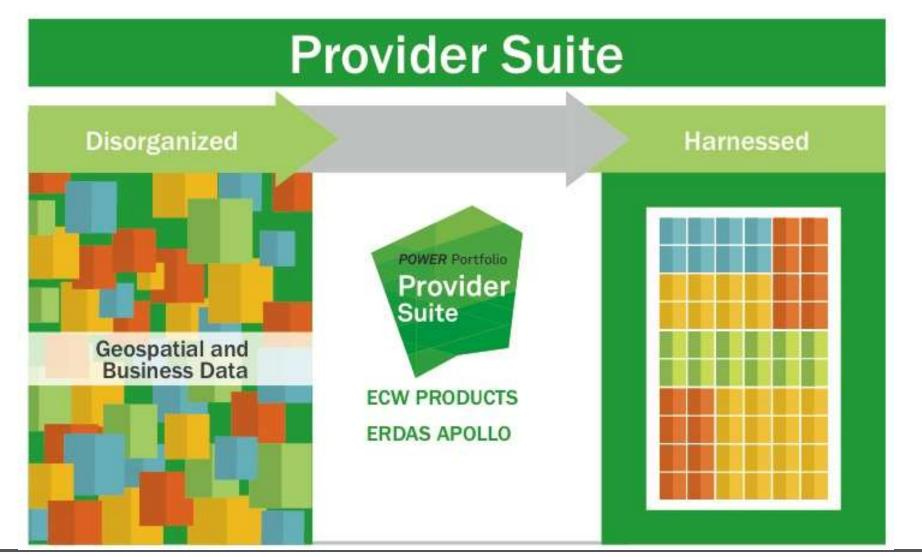
Radar & Point Cloud authoring platform








### The Power to Manage







Confidential

16



### **Big Data Problems at the Organization**










### **ERDAS APOLLO**



A comprehensive enterprise data management solution





### **ECW Technologies**

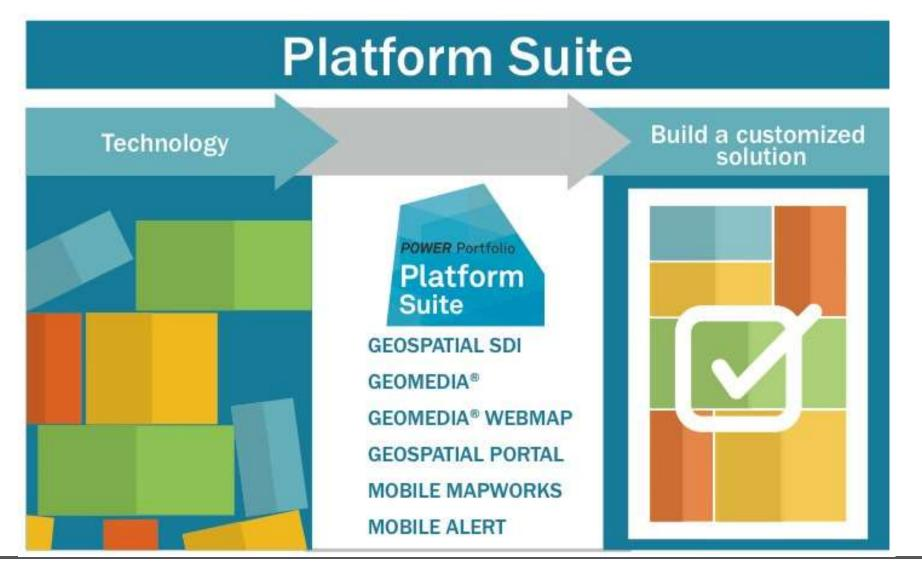


High-performance image compression





### The Power to Build Solutions







### **Business Problems**





# Need a SPECIFIC SOLUTION

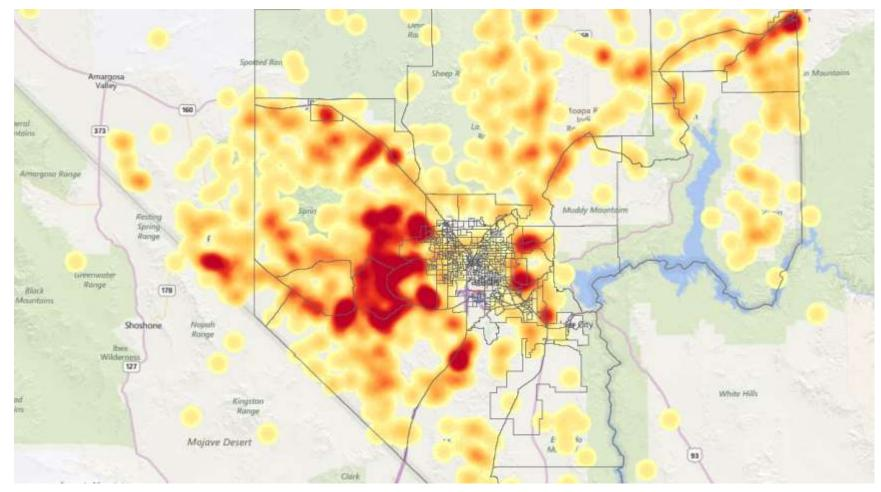
### **NOT AVAILABLE** Out-of-the-Box

Help is HARD TO FIND





### **GeoMedia Smart Client**

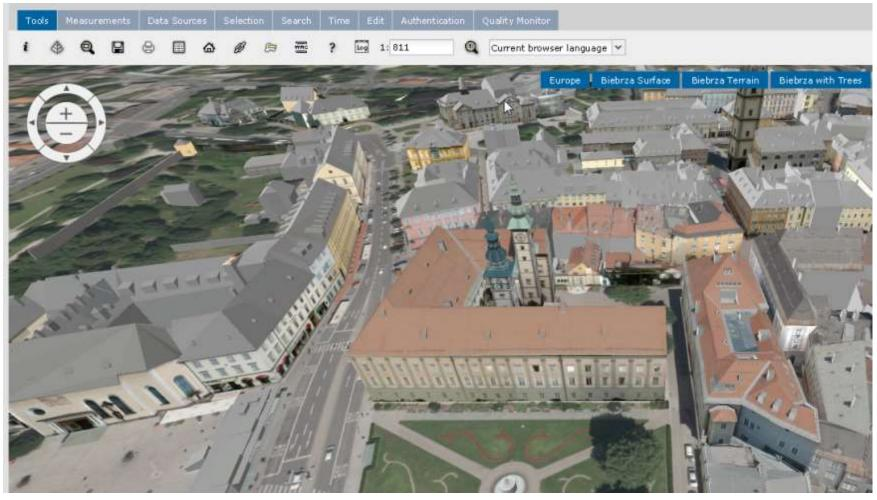


Create and deploy highly focused, geospatial business workflows





### Web GIS



2D/3D web-based enterprise data access and sophisticated analysis





### Mobile MapWorks

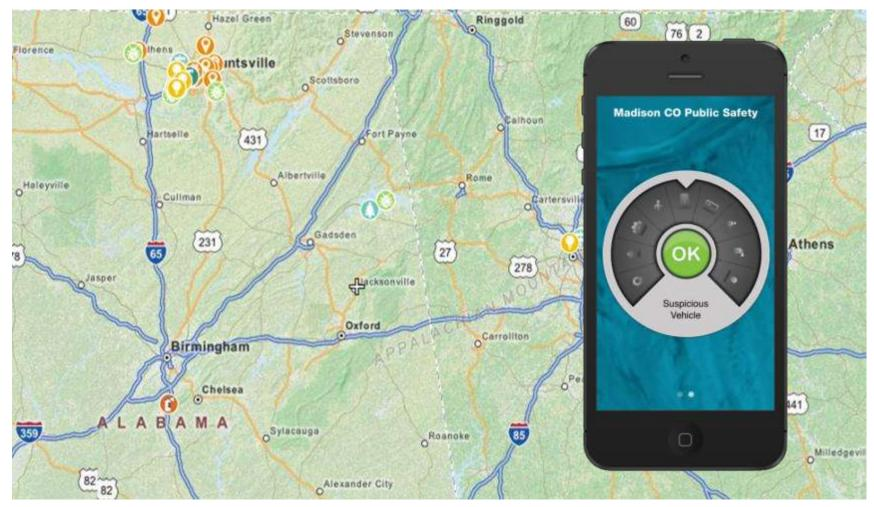


Real time tablet-based editing of enterprise GIS data





### **Mobile Alert**



Cloud-based crowdsourcing of incident information





### Cameras/Sensors – View shed Analysis & visualization





### Hexagon Smart M.App<sup>®</sup>



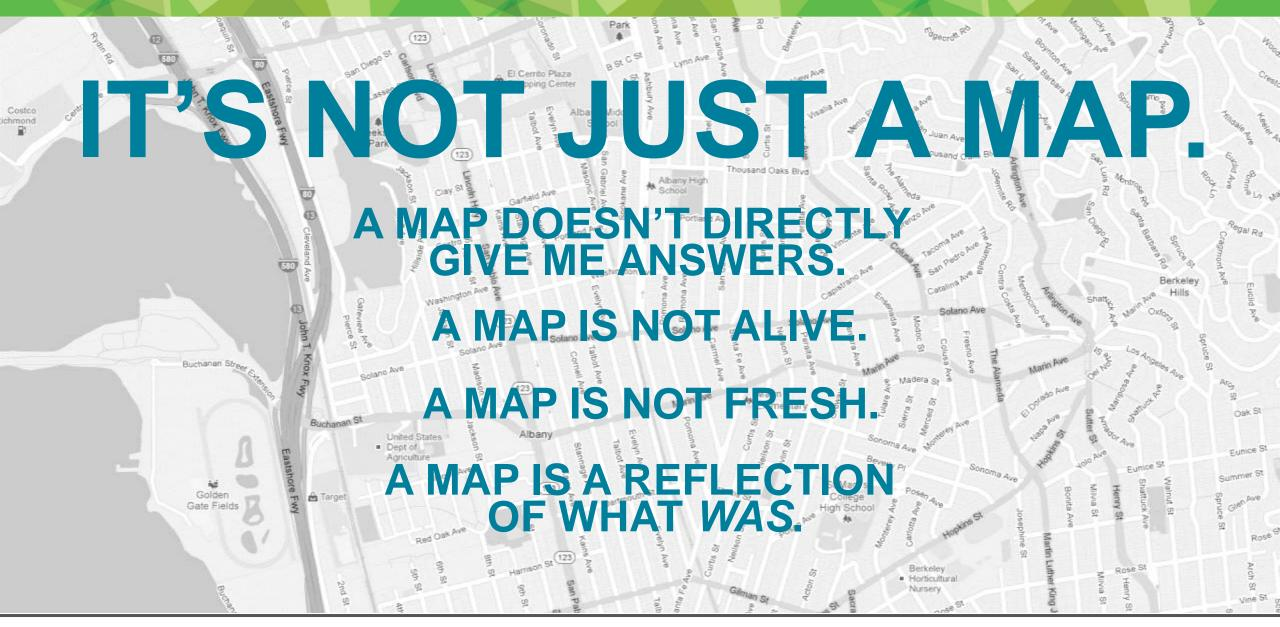






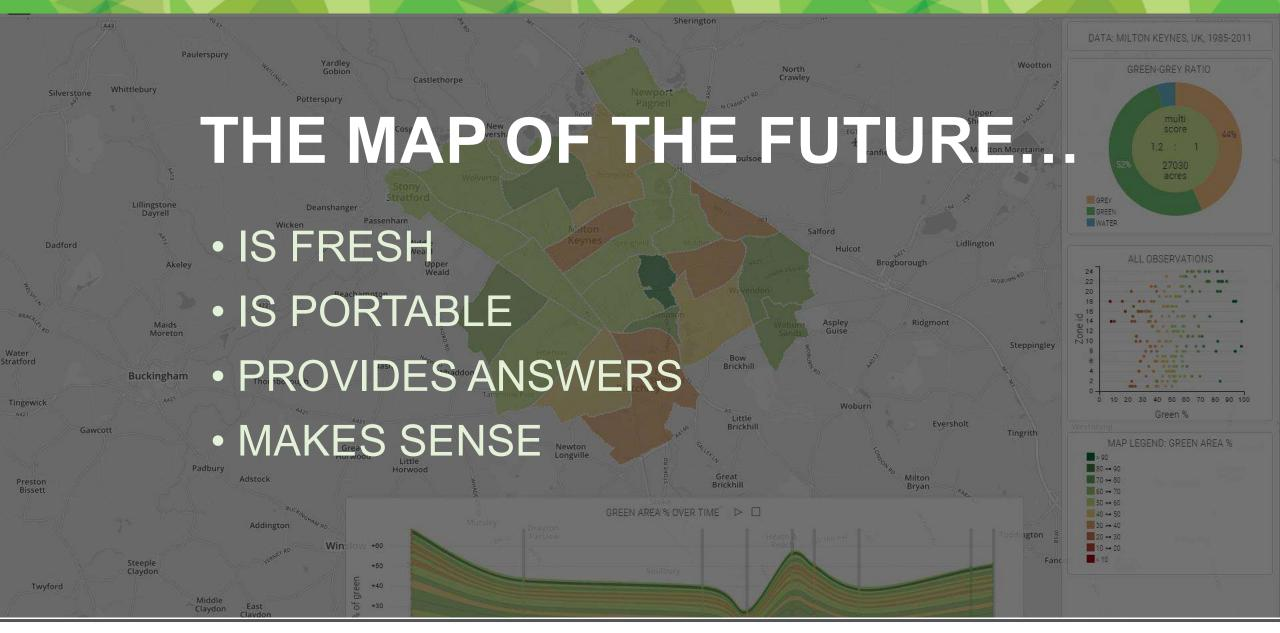






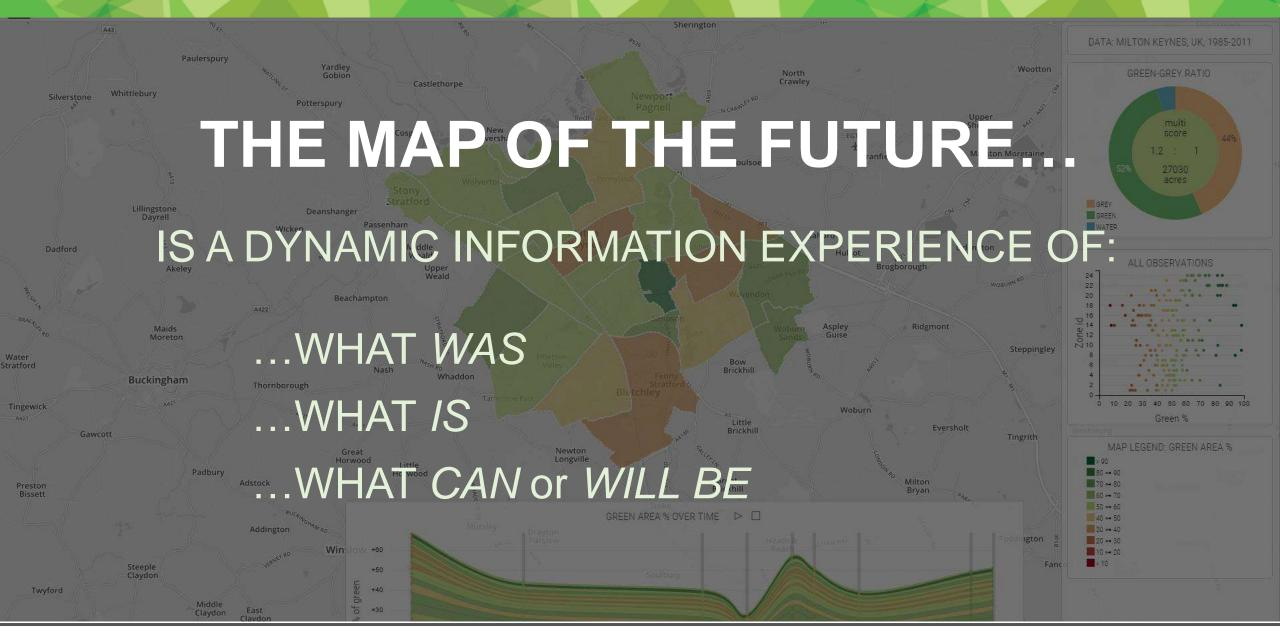






















### Hexagon Smart M.App



Content

**Analytics** 

Workflow

**Presentation** 

# Targeted. Lightweight. Dynamic.





### **Business Problem**



Due to security concerns, some enterprises are unable to capitalize on the value of **Hexagon Smart M.Apps** 





### **M.App Enterprise**



A platform to create geospatial apps within an organization, for that organization



**Dynamically addresses enterprise location-based challenges** 



Can be hosted on premise

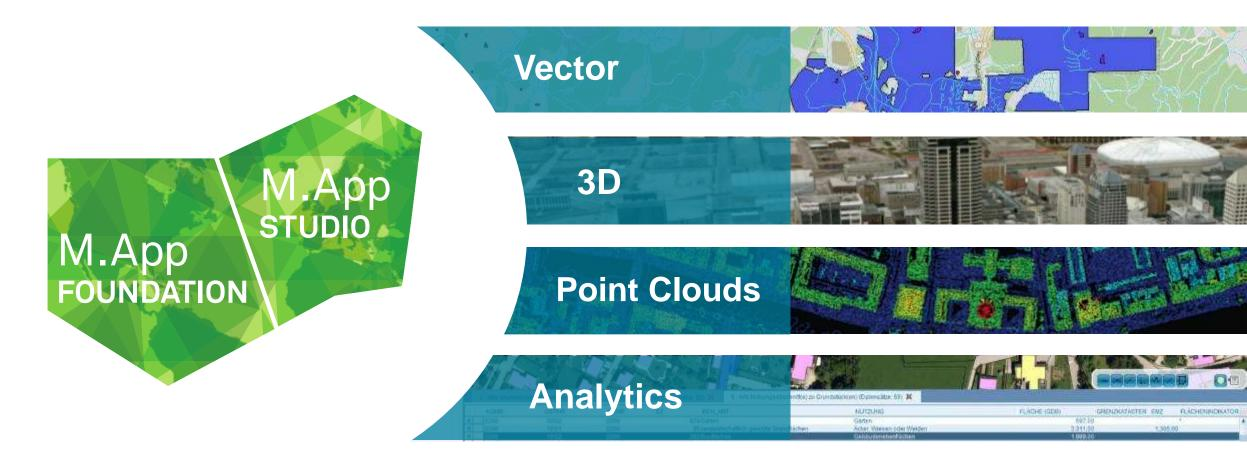


Use the power of Hexagon Smart M.App in your IT / security environment





### **Core Components**













# Security Analysis









### **Hexagon Advantage**



#### SENSORS AND SOFTWARE

The combination of sensors and software is fundamental to delivering productivity and quality improvements across customer organizations



### REAL-WORLD, DIGITAL-WORLD FUSION

Enables decision making based on actual circumstances. Fusing the real and digital worlds delivers dynamic data and actionable information



#### LINKING ISOLATED ISLANDS OF INFORMATION

Actionable information empowers the system – from people to machines – to act and react faster and more intelligently.

